

Griffith Hospital

Environmental Monitoring

Summary Report

ADCO Constructions



1. Environmental Monitoring

asBuilt has been engaged to supply continuous monitoring for Environmental Sensors for the Griffith Hospital Station project in GriffithNSW. Online monitoring is provided via the asBuilt Vault platform.

1.1. VIBRATION MONITORING

asBuilt has supplied Adroit Vibration monitoring equipment which has been Adroit vibration sensors measure vibration levels received on structures from construction in accordance with DIN standard 4150-3:2016. The sensor has been set to the most sensitive amplitude measurement in accordance with the DIN Standard (5mm/s in each plane) for cosmetic damage. They also record the same frequency range against human comfort levels but these have not been isolated in this report.

Each minute, the sensor outputs on the maximum amplitude of any frequency range within the 1-600Hz range. This maximum deflection is shown as a point on the output tables. To offer the best sample rate, the sensor is connected to mains power. There is a batter back-up on board to record with minor power outages. Other specifics of the sensor are:

- Meets DIN4150-3 standard
- Transducer type: Industrial MEMS Accelerometer
- Number of channels: 3-axis
 Frequency range: 1 to 600 Hz
 Measurement Range: +/- 1000 mm/s
- Resolution: 0.05 mm/sEnvironmental rating: IP65



Fig 1 – the relative site location of the Vibration monitor is GPS referenced and located in the position shown on the attached diagram



Fig 2 — The Vibration sensor is installed on a concrete block at the base of the permanent noise barrier near the imaging department. It needs to be installed level in all 3 planes (x, y, & z) to ensure that correct amplitude and velocity measurements will be recorded correctly.

The vibration sensor was turned on using site temporary power on 29 June 2022.

1.2. MONTHLY DEFLECTION RECORDINGS

Each day, deflections in all 3 planes (x, y & z) are recorded. The graphs below are available as a separate daily feed (recorded and stored in Vault) or can be combined to give a monthly view across a 24 hour cycle. The % deflection stored

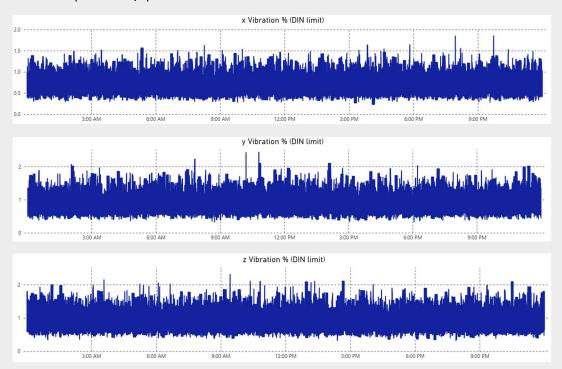
JULY 2023

The monthly output graphs for each plane are shown here. The maximum deflection recorded in each axis were:

X = 1.85% (0.093 mm/s)

Y = 2.44% (0.122mm/s)

Z = 2.31% (0.116 mm/s)



1.3. MONTHLY NOISE MONITORING

asBuilt has supplied Netvox R718-PA7 noise sensors which are dBA weighted and operate on a LoRaWAN frequency range. These basic noise monitors provide a level of record which senses noise level at a certain location and provides a continuous sample rate on mains power. The intent of installing the noise monitors was to provide ADCO a sample system whereby construction activity could be recorded and in the event of a complaint, allow some isolation of noise generating area.

The noise sensors were installed and started recording data from 10th May 2022.



The monitor takes a sample of noise every 10s and records the output data in a graphical format via the asBuilt Vault platform. The Max and Min values for noise are then recorded and shown in the graphs below.

Fig 4 shows the GPS locations of the 3 noises sensors at the site.



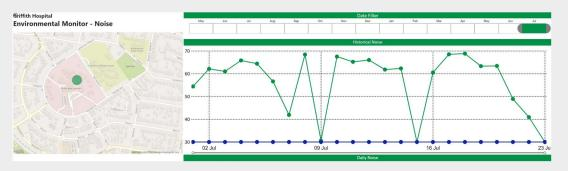




Fig 5, 6 & 7 show the locations of noise monitors NOISAU-009, 008 & 005 on site.

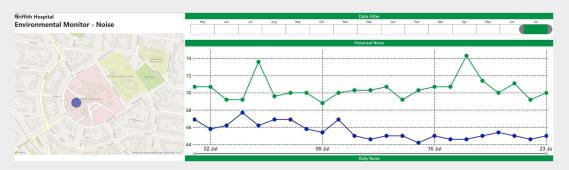
Note: The noise data feed supplier mistakenly terminated the data feed, resulting in an interruption of the delivery and loss of noise data between the 24th of July and the 15th August 2023.

NOISE READINGS FROM NOISAU-005



The noise readings from sensor NOISAU-005, located near the scanning department showed a peak noise value of 68.8dB on 18^{th} July 2023.

NOISE READINGS FROM NOISAU-008



The noise readings from sensor NOISAU-009, located near the ADCO Site Sheds showed a peak noise value of 74.3dB on 18th July 2023. This peak event lasted approximately 18 minutes.

NOISE READINGS FROM NOISAU-009



The noise readings from sensor NOISAU-008, located near the Residents boundary on Animoo Ave showed a peak noise value of 69.1dB on 19th July 2023.

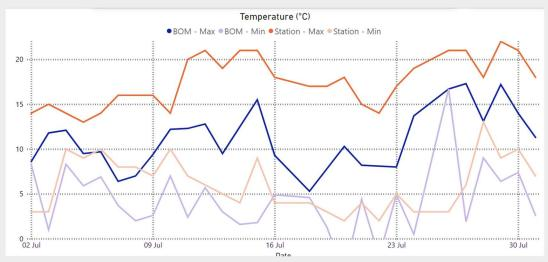
1.4. WEATHER RECORD

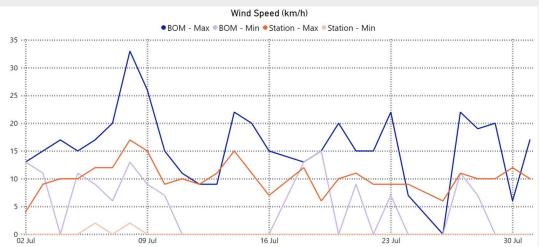
asBuilt has been recording Bureau of Meteorology (BOM) feeds for weather at Griffith airport since 17th February 2022. On 5th August, the feed from the ADCO site-based weather station started to produce data that was overlaid with BOM data to give a comparative record. This a useful comparator as the closest industry recognised BOM feed can sometimes be several kilometres from the construction site. asBuilt records 4 main interest areas from the BOM feeds across the country.

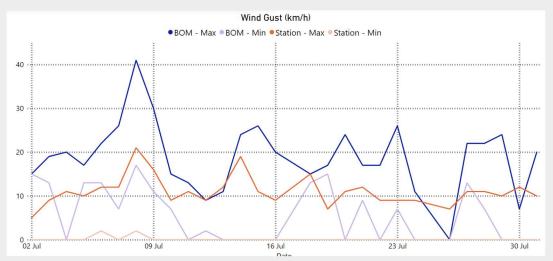
- Temperature
- Wind Speed
- Wind Gusts
- Rainfall

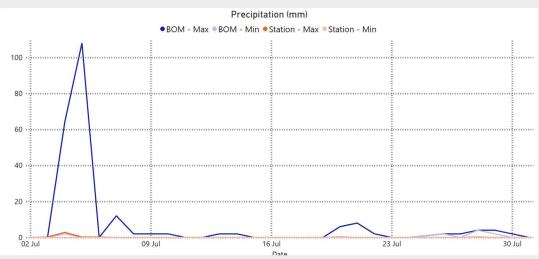
This has been known to deliver a different record of local weather experience at site and can be useful in forming construction claims for weather events. It can also be a useful record for other events at site other than weather when establishing a qualitative record (e.g. a concrete pour or material exposure to elements on site). A sample is recorded every 20 min from the BOM feed, but the graphs below only show daily maximums. More granular data can be provided upon request.

The PURPLE line in the below graphs indicated measurements from the BOM Feed. The ORANGE lines indicate the site based weather station feed.









About asBuilt

Established in 2012 and entrusted by major bluechip brands, asBuilt are Digital Engineering Experts and one of the largest and most experienced, independent specialist Building Information Modelling (BIM) consultancies in Australasia.

asBuilt has developed unique workflows and customised software that enables stakeholders to align and collaborate in a structured digital environment.

asBuilt are on a mission to help the construction industry digitally transform. We enable multiple streams of built data to unite – as a digital twin. Infrastructure becomes digital. It is clickable, analysable and tells a story.

In this smart form it can: connect people, communicate, learn, and forecast.



Auckland T: +64 9 377 8450 57 Woodside Avenue Northcote Auckland 0627 New Zealand

Wellington T: +64 9 377 8450 Level 2 Pencarrow House 1 Willeston Street Wellington 6011 New Zealand

Sydney T: +61 2 8880 0426 4 Holt Street McMahons Point Sydney, NSW 2060 Australia

Melbourne T: +61 2 8880 0426 Level 6 40 City Road Melbourne VIC 3006 Australia





Griffith Hospital

Environmental Monitoring

Summary Report

ADCO Constructions



1. Environmental Monitoring

asBuilt has been engaged to supply continuous monitoring for Environmental Sensors for the Griffith Hospital Station project in GriffithNSW. Online monitoring is provided via the asBuilt Vault platform.

1.1. VIBRATION MONITORING

asBuilt has supplied Adroit Vibration monitoring equipment which has been Adroit vibration sensors measure vibration levels received on structures from construction in accordance with DIN standard 4150-3:2016. The sensor has been set to the most sensitive amplitude measurement in accordance with the DIN Standard (5mm/s in each plane) for cosmetic damage. They also record the same frequency range against human comfort levels but these have not been isolated in this report.

Each minute, the sensor outputs on the maximum amplitude of any frequency range within the 1-600Hz range. This maximum deflection is shown as a point on the output tables. To offer the best sample rate, the sensor is connected to mains power. There is a batter back-up on board to record with minor power outages. Other specifics of the sensor are:

- Meets DIN4150-3 standard
- Transducer type: Industrial MEMS Accelerometer
- Number of channels: 3-axis
 Frequency range: 1 to 600 Hz
 Measurement Range: +/- 1000 mm/s
- Resolution: 0.05 mm/sEnvironmental rating: IP65



Fig 1 – the relative site location of the Vibration monitor is GPS referenced and located in the position shown on the attached diagram



Fig 2 — The Vibration sensor is installed on a concrete block at the base of the permanent noise barrier near the imaging department. It needs to be installed level in all 3 planes (x, y, & z) to ensure that correct amplitude and velocity measurements will be recorded correctly.

The vibration sensor was turned on using site temporary power on 29 June 2022.

1.2. MONTHLY DEFLECTION RECORDINGS

Each day, deflections in all 3 planes (x, y & z) are recorded. The graphs below are available as a separate daily feed (recorded and stored in Vault) or can be combined to give a monthly view across a 24 hour cycle. The % deflection stored

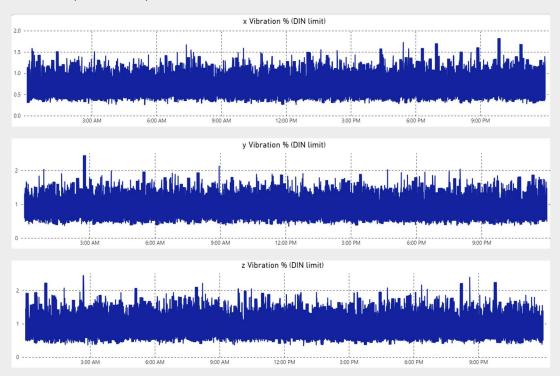
AUGUST 2023

The monthly output graphs for each plane are shown here. The maximum deflection recorded in each axis were:

X = 1.82% (0.091 mm/s)

Y = 2.44% (0.122mm/s)

Z = 2.44% (0.122 mm/s)



1.3. NOISE MONITORING

asBuilt has supplied Netvox R718-PA7 noise sensors which are dBA weighted and operate on a LoRaWAN frequency range. These basic noise monitors provide a level of record which senses noise level at a certain location and provides a continuous sample rate on mains power. The intent of installing the noise monitors was to provide ADCO a sample system whereby construction activity could be recorded and in the event of a complaint, allow some isolation of noise generating area.

The noise sensors were installed and started recording data from 10th May 2022.



The monitor takes a sample of noise every 10s and records the output data in a graphical format via the asBuilt Vault platform. The Max and Min values for noise are then recorded and shown in the graphs below.

Fig 4 shows the GPS locations of the 3 noises sensors at the site.

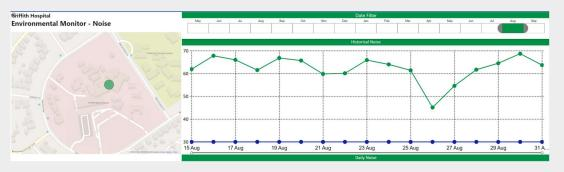






Fig 5, 6 & 7 show the locations of noise monitors NOISAU-009, 008 & 005 on site.

Note: The noise data feed supplier mistakenly terminated the data feed, resulting in an interruption of the delivery and loss of noise data between the 24th of July and the 15th August 2023.



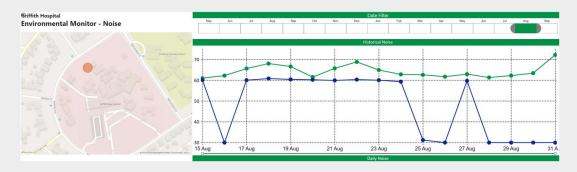
The noise readings from sensor NOISAU-005, located near the scanning department showed a peak noise value of 68.7dB on 30th August 2023.

NOISE READINGS FROM NOISAU-008



The noise readings from sensor NOISAU-009, located near the ADCO Site Sheds showed a peak noise value of 71.4 dB on 16^{th} August 2023. This peak event lasted approximately 18 minutes.

NOISE READINGS FROM NOISAU-009



The noise readings from sensor NOISAU-008, located near the Residents boundary on Animoo Ave showed a peak noise value of 72.2dB on 31st August 2023.

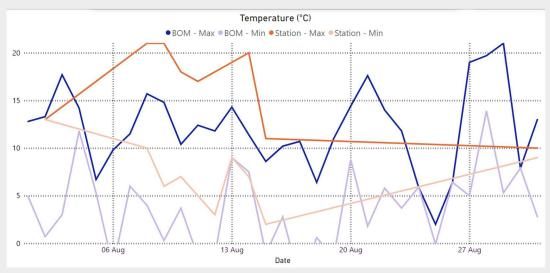
1.4. WEATHER RECORD

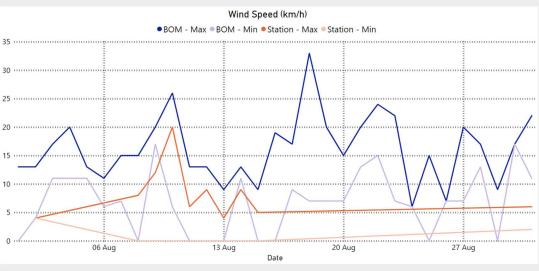
asBuilt has been recording Bureau of Meteorology (BOM) feeds for weather at Griffith airport since 17th February 2022. On 5th August, the feed from the ADCO site-based weather station started to produce data that was overlaid with BOM data to give a comparative record. This a useful comparator as the closest industry recognised BOM feed can sometimes be several kilometres from the construction site. asBuilt records 4 main interest areas from the BOM feeds across the country.

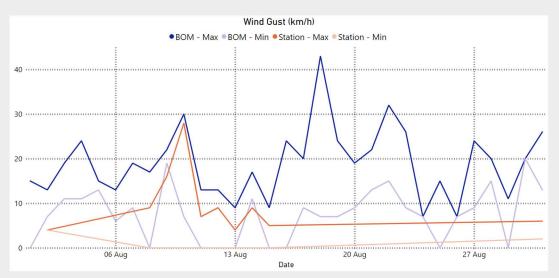
- Temperature
- Wind Speed
- Wind Gusts
- Rainfall

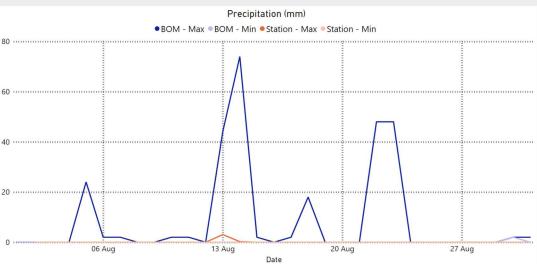
This has been known to deliver a different record of local weather experience at site and can be useful in forming construction claims for weather events. It can also be a useful record for other events at site other than weather when establishing a qualitative record (e.g. a concrete pour or material exposure to elements on site). A sample is recorded every 20 min from the BOM feed, but the graphs below only show daily maximums. More granular data can be provided upon request.

The PURPLE line in the below graphs indicated measurements from the BOM Feed. The ORANGE lines indicate the site based weather station feed.









About asBuilt

Established in 2012 and entrusted by major bluechip brands, asBuilt are Digital Engineering Experts and one of the largest and most experienced, independent specialist Building Information Modelling (BIM) consultancies in Australasia.

asBuilt has developed unique workflows and customised software that enables stakeholders to align and collaborate in a structured digital environment.

asBuilt are on a mission to help the construction industry digitally transform. We enable multiple streams of built data to unite – as a digital twin. Infrastructure becomes digital. It is clickable, analysable and tells a story.

In this smart form it can: connect people, communicate, learn, and forecast.



Auckland T: +64 9 377 8450 57 Woodside Avenue Northcote Auckland 0627 New Zealand

Wellington T: +64 9 377 8450 Level 2 Pencarrow House 1 Willeston Street Wellington 6011 New Zealand

Sydney T: +61 2 8880 0426 4 Holt Street McMahons Point Sydney, NSW 2060 Australia

Melbourne T: +61 2 8880 0426 Level 6 40 City Road Melbourne VIC 3006 Australia





Griffith Hospital

Environmental Monitoring

Summary Report

ADCO Constructions



1. Environmental Monitoring

asBuilt has been engaged to supply continuous monitoring for Environmental Sensors for the Griffith Hospital Station project in GriffithNSW. Online monitoring is provided via the asBuilt Vault platform.

1.1. VIBRATION MONITORING

asBuilt has supplied Adroit Vibration monitoring equipment which has been Adroit vibration sensors measure vibration levels received on structures from construction in accordance with DIN standard 4150-3:2016. The sensor has been set to the most sensitive amplitude measurement in accordance with the DIN Standard (5mm/s in each plane) for cosmetic damage. They also record the same frequency range against human comfort levels but these have not been isolated in this report.

Each minute, the sensor outputs on the maximum amplitude of any frequency range within the 1-600Hz range. This maximum deflection is shown as a point on the output tables. To offer the best sample rate, the sensor is connected to mains power. There is a batter back-up on board to record with minor power outages. Other specifics of the sensor are:

• Meets DIN4150-3 standard

• Transducer type: Industrial MEMS Accelerometer

Number of channels: 3-axis
Frequency range: 1 to 600 Hz
Measurement Range: +/- 1000 mm/s

Resolution: 0.05 mm/sEnvironmental rating: IP65



Fig 1 – the relative site location of the Vibration monitor is GPS referenced and located in the position shown on the attached diagram



Fig 2 — The Vibration sensor is installed on a concrete block at the base of the permanent noise barrier near the imaging department. It needs to be installed level in all 3 planes (x, y, & z) to ensure that correct amplitude and velocity measurements will be recorded correctly.

The vibration sensor was turned on using site temporary power on 29 June 2022.

1.2. MONTHLY DEFLECTION RECORDINGS

Each day, deflections in all 3 planes (x, y & z) are recorded. The graphs below are available as a separate daily feed (recorded and stored in Vault) or can be combined to give a monthly view across a 24 hour cycle. The % deflection stored

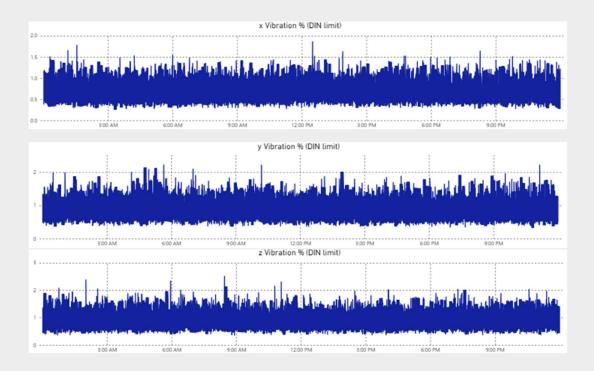
SEPTEMBER 2023

The monthly output graphs for each plane are shown here. The maximum deflection recorded in each axis were:

X = 1.86% (0.093 mm/s)

Y = 2.22% (0.111 mm/s)

Z = 2.50% (0.125 mm/s)



1.3. NOISE MONITORING

asBuilt has supplied Netvox R718-PA7 noise sensors which are dBA weighted and operate on a LoRaWAN frequency range. These basic noise monitors provide a level of record which senses noise level at a certain location and provides a continuous sample rate on mains power. The intent of installing the noise monitors was to provide ADCO a sample system whereby construction activity could be recorded and in the event of a complaint, allow some isolation of noise generating area.

The noise sensors were installed and started recording data from 10^{th} May 2022.



The monitor takes a sample of noise every 10s and records the output data in a graphical format via the asBuilt Vault platform. The Max and Min values for noise are then recorded and shown in the graphs below.

Fig 4 shows the GPS locations of the 3 noises sensors at the site.

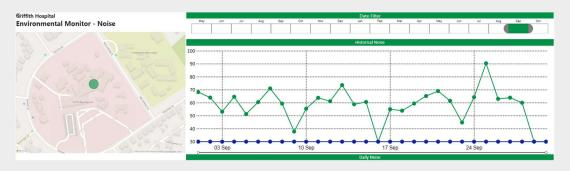






Fig 5, 6 & 7 show the locations of noise monitors NOISAU-009, 008 & 005 on site.

NOISE READINGS FROM NOISAU-005



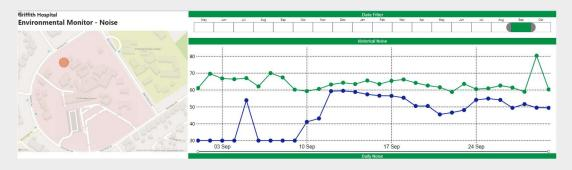
The noise readings from sensor NOISAU-005, located near the scanning department showed a peak noise value of 90.4dB on 25^{th} September 2023.

NOISE READINGS FROM NOISAU-008



The noise readings from sensor NOISAU-009, located near the ADCO Site Sheds showed a peak noise value of 84.9dB on 28th September 2023. This peak event lasted approximately 18 minutes.

NOISE READINGS FROM NOISAU-009



The noise readings from sensor NOISAU-008, located near the Residents boundary on Animoo Ave showed a peak noise value of 80.3dB on 29th September 2023.

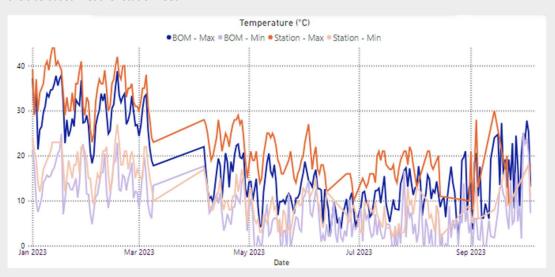
1.4. WEATHER RECORD

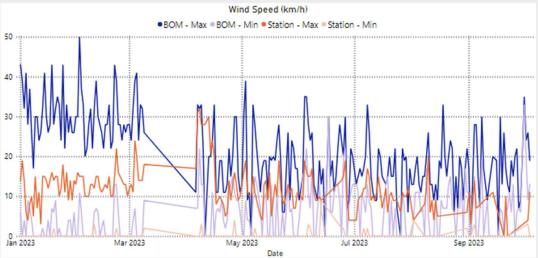
asBuilt has been recording Bureau of Meteorology (BOM) feeds for weather at Griffith airport since 17th February 2022. On 5th August, the feed from the ADCO site-based weather station started to produce data that was overlaid with BOM data to give a comparative record. This a useful comparator as the closest industry recognised BOM feed can sometimes be several kilometres from the construction site. asBuilt records 4 main interest areas from the BOM feeds across the country.

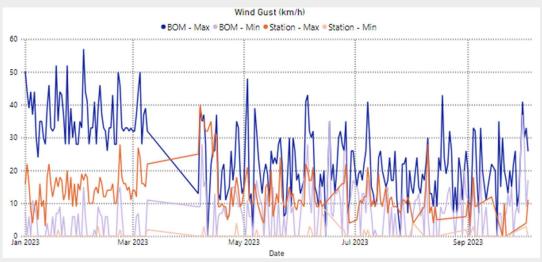
- Temperature
- Wind Speed
- Wind Gusts
- Rainfall

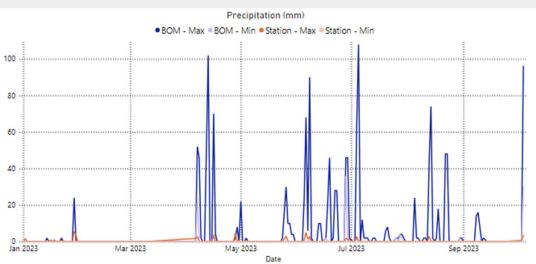
This has been known to deliver a different record of local weather experience at site and can be useful in forming construction claims for weather events. It can also be a useful record for other events at site other than weather when establishing a qualitative record (e.g. a concrete pour or material exposure to elements on site). A sample is recorded every 20 min from the BOM feed, but the graphs below only show daily maximums. More granular data can be provided upon request.

The PURPLE line in the below graphs indicated measurements from the BOM Feed. The ORANGE lines indicate the site based weather station feed.









About asBuilt

Established in 2012 and entrusted by major bluechip brands, asBuilt are Digital Engineering Experts and one of the largest and most experienced, independent specialist Building Information Modelling (BIM) consultancies in Australasia.

asBuilt has developed unique workflows and customised software that enables stakeholders to align and collaborate in a structured digital environment.

Our Purpose: A Smarter World. Digitally.

asBuilt are on a mission to help the construction industry digitally transform. We enable multiple streams of built data to unite – as a digital twin. Infrastructure becomes digital. It is clickable, analysable and tells a story.

In this smart form it can: connect people, communicate, learn, and forecast.



Auckland T: +64 9 377 8450 57 Woodside Avenue Northcote Auckland 0627 New Zealand Wellington T: +64 9 377 8450 Level 2 Pencarrow House 1 Willeston Street Wellington 6011 New Zealand Sydney T: +61 2 8880 0426 4 Holt Street McMahons Point Sydney, NSW 2060 Australia Melbourne T: +61 2 8880 0426 Level 6 40 City Road Melbourne VIC 3006 Australia



Griffith Hospital

Environmental Monitoring

Summary Report

ADCO Constructions



1. Environmental Monitoring

asBuilt has been engaged to supply continuous monitoring for Environmental Sensors for the Griffith Hospital Station project in GriffithNSW. Online monitoring is provided via the asBuilt Vault platform.

1.1. VIBRATION MONITORING

asBuilt has supplied Adroit Vibration monitoring equipment which has been Adroit vibration sensors measure vibration levels received on structures from construction in accordance with DIN standard 4150-3:2016. The sensor has been set to the most sensitive amplitude measurement in accordance with the DIN Standard (5mm/s in each plane) for cosmetic damage. They also record the same frequency range against human comfort levels but these have not been isolated in this report.

Each minute, the sensor outputs on the maximum amplitude of any frequency range within the 1-600Hz range. This maximum deflection is shown as a point on the output tables. To offer the best sample rate, the sensor is connected to mains power. There is a batter back-up on board to record with minor power outages. Other specifics of the sensor are:

• Meets DIN4150-3 standard

• Transducer type: Industrial MEMS Accelerometer

Number of channels: 3-axis
Frequency range: 1 to 600 Hz
Measurement Range: +/- 1000 mm/s

Resolution: 0.05 mm/sEnvironmental rating: IP65



Fig 1 – the relative site location of the Vibration monitor is GPS referenced and located in the position shown on the attached diagram



Fig 2 — The Vibration sensor is installed on a concrete block at the base of the permanent noise barrier near the imaging department. It needs to be installed level in all 3 planes (x, y, & z) to ensure that correct amplitude and velocity measurements will be recorded correctly.

The vibration sensor was turned on using site temporary power on 29 June 2022.

1.2. MONTHLY DEFLECTION RECORDINGS

Each day, deflections in all 3 planes (x, y & z) are recorded. The graphs below are available as a separate daily feed (recorded and stored in Vault) or can be combined to give a monthly view across a 24 hour cycle. The % deflection stored

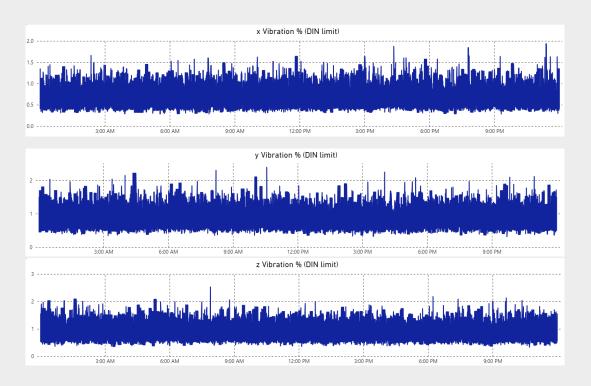
OCTOBER 2023

The monthly output graphs for each plane are shown here. The maximum deflection recorded in each axis were:

X = 1.93% (0.0965 mm/s)

Y = 2.39% (0.1195mm/s)

Z = 2.53% (0.1265 mm/s)



1.3. NOISE MONITORING

asBuilt has supplied Netvox R718-PA7 noise sensors which are dBA weighted and operate on a LoRaWAN frequency range. These basic noise monitors provide a level of record which senses noise level at a certain location and provides a continuous sample rate on mains power. The intent of installing the noise monitors was to provide ADCO a sample system whereby construction activity could be recorded and in the event of a complaint, allow some isolation of noise generating area.

The noise sensors were installed and started recording data from 10^{th} May 2022.



The monitor takes a sample of noise every 10s and records the output data in a graphical format via the asBuilt Vault platform. The Max and Min values for noise are then recorded and shown in the graphs below.

Fig 4 shows the GPS locations of the 3 noises sensors at the site.

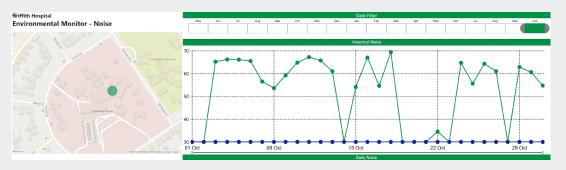






Fig 5, 6 & 7 show the locations of noise monitors NOISAU-009, 008 & 005 on site.

NOISE READINGS FROM NOISAU-005



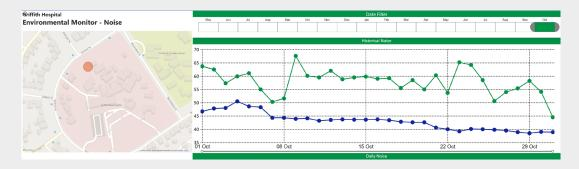
The noise readings from sensor NOISAU-005, located near the scanning department showed a peak noise value of 69.4dB on 18th October 2023.

NOISE READINGS FROM NOISAU-008



The noise readings from sensor NOISAU-009, located near the ADCO Site Sheds showed a peak noise value of 85.6dB on 12th October 2023. This peak event lasted approximately 18 minutes.

NOISE READINGS FROM NOISAU-009



The noise readings from sensor NOISAU-008, located near the Residents boundary on Animoo Ave showed a peak noise value of 67.6dB on 9th October 2023.

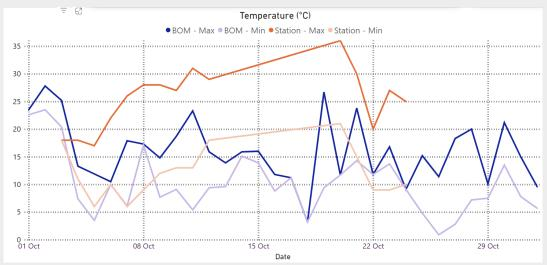
1.4. WEATHER RECORD

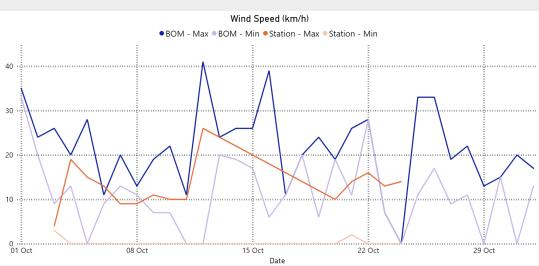
asBuilt has been recording Bureau of Meteorology (BOM) feeds for weather at Griffith airport since 17th February 2022. On 5th August, the feed from the ADCO site-based weather station started to produce data that was overlaid with BOM data to give a comparative record. This a useful comparator as the closest industry recognised BOM feed can sometimes be several kilometres from the construction site. asBuilt records 4 main interest areas from the BOM feeds across the country.

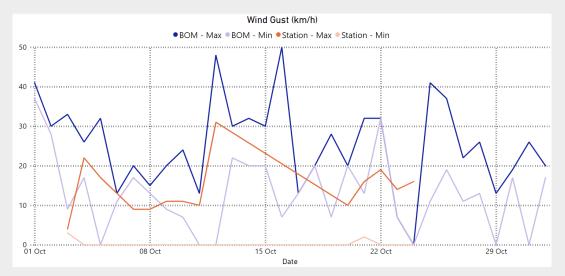
- Temperature
- Wind Speed
- Wind Gusts
- Rainfall

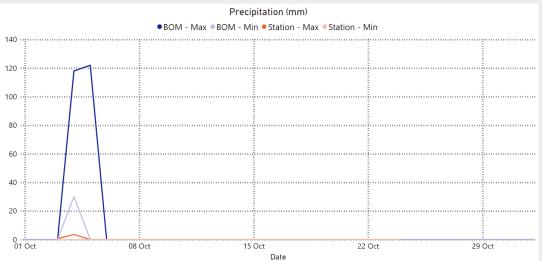
This has been known to deliver a different record of local weather experience at site and can be useful in forming construction claims for weather events. It can also be a useful record for other events at site other than weather when establishing a qualitative record (e.g. a concrete pour or material exposure to elements on site). A sample is recorded every 20 min from the BOM feed, but the graphs below only show daily maximums. More granular data can be provided upon request.

The PURPLE line in the below graphs indicated measurements from the BOM Feed. The ORANGE lines indicate the site based weather station feed.









About asBuilt

Established in 2012 and entrusted by major bluechip brands, asBuilt are Digital Engineering Experts and one of the largest and most experienced, independent specialist Building Information Modelling (BIM) consultancies in Australasia.

asBuilt has developed unique workflows and customised software that enables stakeholders to align and collaborate in a structured digital environment.

asBuilt are on a mission to help the construction industry digitally transform. We enable multiple streams of built data to unite – as a digital twin. Infrastructure becomes digital. It is clickable, analysable and tells a story.

In this smart form it can: connect people, communicate, learn, and forecast.



Auckland T: +64 9 377 8450 57 Woodside Avenue Northcote Auckland 0627 New Zealand

Wellington T: +64 9 377 8450 Level 2 Pencarrow House 1 Willeston Street Wellington 6011 New Zealand

Sydney T: +61 2 8880 0426 4 Holt Street McMahons Point Sydney, NSW 2060 Australia

Melbourne T: +61 2 8880 0426 Level 6 40 City Road Melbourne VIC 3006 Australia

